OREGON SURVEYOR

Vol. 35 No. 6 Nov/Dec 2012

ENETAIZING FUTURE

PLSO Conference January 23–25, 2013

2012 PLSO OFFICERS

CHAIR MASON MARKER

Central

Mid-west

Pioneer

3

Roque

River

South

Central

5

Southwest

6

Umpqua

Willamette

8

Blue

Mountain

541-273-2191 | mason.marker@oit.edu

CHAIR-ELECT LEE SPURGEON

503-656-4915 | lee@lovelandsurveys.com

PAST CHAIR GARY ANDERSON

PRESIDENT

PRESIDENT

PRESIDENT

PRESIDENT

PRESIDENT

PRESIDENT

PRESIDENT

PRESIDENT

PRESIDENT

PRESIDENT-ELECT

PRESIDENT-ELECT

PRESIDENT-ELECT

PRESIDENT-ELECT

PRESIDENT-ELECT

PRESIDENT-ELECT

PRESIDENT-ELECT

PRESIDENT-ELECT

PRESIDENT-ELECT

SECRETARY/TREASURER

SECRETARY/TREASURER

SECRETARY/TREASURER

SECRETARY/TREASURER

SECRETARY/TREASURER

SECRETARY/TREASURER

SECRETARY/TREASURER

SECRETARY/TREASURER

SECRETARY/TREASURER

503-684-0652 | ganderson@westlakeconsultants.com

Andrew Huston

David Williams

Erik Huffman

Ryan Erickson

John Thatcher

Jered McGrath

Stephan Barott

Joseph A. Bova

Tom Del-Santo

Ernest Lundeen

Mike Erickson

Corey Woodruff

Carl Sweeden

David Edwards

Jamey Montoya

Nathan Magness

Brent Knapp

Chris Glantz

Rod Lewis

Tom Battey

Steve Haddock

Mike Dado

Keith Rhine

Fred Frantz

John Oakes

Ben Stacy

Ron Rice

EXECUTIVE SECRETARY

MARY VANNATTA, CAE

ahuston@whpacific.com

ehuffman@centurywest.com

davew@hwa-inc.org

ronrice@geomax.us

oakes@poage.net

jthatch1@ch2m.com

sbarott@charter.net

faf@bisp.net

bojova@aol.com

keith@rc-grp.com

info@chsurveyinc.com

mcgrathjered@hotmail.com

tom@ci.klamath-falls.or.us

ernest.lundeen@oit.edu

merickson@dyerpart.com

topgun58@qwestoffice.net

brent.knapp@umpqua.com

insanity4free@yahoo.com

magness@wbcable.net

lewis.survey@eotnet.net

witnesstree@eoni.net

tbattey@andersonperry.com

cagl@deainc.com

coreywoodruff@stuntzner.com

cslandsurveying@douglasfast.net

mldado@charter.net

rerickson@egrassoc.com

PO Box 2646 Salem, OR 97308-2646 503-585-4551 execdirector@plso.org

ARCHIVES Roger Galles

AWARDS

ACSM/NSPS

Scott Freshwaters

Bob Neathamer

Logan Miles

BUDGET

Gary Johnston

BY-LAWS/CONSTITUTION

COMMITTEE CHAIRS

Brent Bacon

CONFERENCE

Tim Kent

EDUCATIONAL GOALS & ACTIONS

Gary Anderson Joe Ferguson

GEOCACHE

Ryan Godsey

Dan Linscheid

GPS USERS GROUP

John Minor

INTERNET/WEBPAGE

Tyler Parsons

LEGISLATION

Scott Freshwaters

Dan Linscheid

DACES LIAISON

Scott Freshwaters

Pat Gaylord

OSBEELS LIAISON

Mark Mayer

PPI FUND

Gary Anderson

PROFESSIONAL PRACTICES

Bob Neathamer

PUBLICATIONS

(THE OREGON SURVEYOR)

Oran Abbott, Greg Crites,

Paul Galli, Chuck Wiley

SCHOLARSHIP

Steve Haddock

STRATEGIC PLAN

Gary Johnston

TRIG-STAR

Joe Ferguson

WESTFED

John Thatcher

PLSO office MAIL PO Box 2646, Salem, OR 97308

> PHONE 503-585-4551 FAX 503-585-8547 EMAIL office@plso.org WEB www.plso.org

Renew your PLSO membership online at www.plso.org.









THE OREGON SURVEYOR

Volume 35, No. 6 November/December 2012

Professional Land Surveyors of Oregon

Executive Director

Mary VanNatta, CAE
PO Box 2646
Salem, OR 97308-2646
503-585-4551 • Fax: 503-585-8547
execdirector@plso.org
www.plso.org

Publications Committee

Oran Abbott, PLS, Editor oranabbott@gmail.com Greg Crites • gac@deainc.com Paul Galli • paulg@hhpr.com Chuck Wiley • charleswiley@gmail.com

Published by LLM Publications, Inc.

8201 SE 17th Ave
Portland, OR 97202
503-445-2220 • 800-647-1511
www.AssociationPublications.com

President

Linda L. Pope

Advertising

Dustin Lewis

Design

Lisa J. Switalla



© 2012 LLM Publications, Inc.

CONTENTS

From your Chair	3
Editor's Note	4
View from the PLSO office	5
2013 PLSO Annual Conference	6–9
Triathlon—PLSO Team TriPod results	10
The Prime Meridian	11
The Lost Surveyor	11

Editor's Note In order to stay within the parameters of the revised PLSO budget, this is a smaller issue of *The Oregon Surveyor*. For chapter meeting minutes please visit the PLSO website at www.plso.org.

Cover photo by Tymun Abbott

Editor's Note: This picture was taken just south of Haystack Rock in Cannon Beach, Ore. Tymun and I ran down to the rocks to get the picture. When we were standing on the beach, we could not see the scene depicted on the photograph. The star burst from the sun can *only* be seen by the shutter on the camera. Tymun didn't know he had the shot until he looked at the pictures later.

The Oregon Surveyor is a publication of the Professional Land Surveyors of Oregon (PLSO). It is provided as a medium for the expression of individual opinions concerning topics relating to the Land Surveying profession.

ADDRESS CHANGES & BUSINESS

All notifications for changes of address, membership inquiries and PLSO business should be directed to: Mary VanNatta CAE, VanNatta Public Relations, 503-585-4551 • Fax: 503-585-8547, execdirector@plso.org

EDITORIAL MATTERS & CONTRIBUTIONS OF MATERIAL

Editorial matters should be directed to Greg Crites, gac@deainc.com or Oran Abbott, 503-475-5523, oranabbott@gmail.com. *The Oregon Surveyor* welcomes your articles, comments and photos for publication. PLSO assumes no responsibility for statements expressed in this publication.

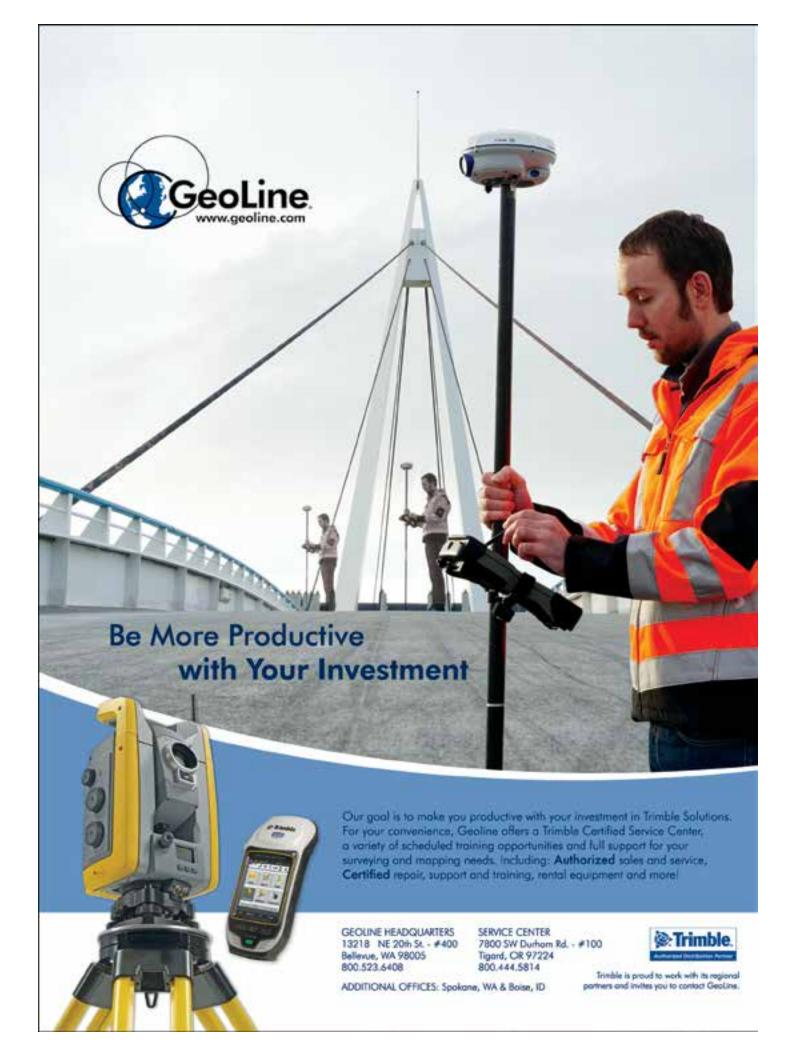
Send materials to Lisa Switalla, lisa@llm.com. For an editorial calendar, contact lisa@llm.com.

ADVERTISING POLICY

Advertising content and materials are subject to approval of the PLSO Board and LLM Publications, Inc. The publisher reserves the right to reject any advertising that simulates copy; material must be clearly marked as "Advertisement." For advertising information, contact: Dustin Lewis at 503-445-2234 or 800-647-1511 x2234, dustin@llm.com. Send display ads or artwork in digital format to ads@llm.com. For submission guidelines, email ads@llm.com.

The Lost Surveyor Answer: The Lost Surveyor is standing inside of First Immanuel Lutheran Church, located at 1816 NW Irving St. in Portland. The church, dedicated in 1906, has stained glass on three sides of the building. On a sunny day you are enveloped in color.

Renew your PLSO membership at www.PLSO.org.



From your Chair

■ Mason Marker, PLS; 2012 PLSO Chair

Thank You for a Year of Learning

t is hard to believe, but my year as chair of the PLSO is nearly over!
This "Letter from your Chair" will be my last to all of you as I prepare to pass the gavel to Lee Spurgeon. In this last letter, I would like to thank the Board of Directors and all the members of the PLSO for the opportunity to serve as your leader. Although it has been a year of challenges, the opportunity to be Chair has been full of learning experiences. During the year, I have learned some important things about our organization and the people who make it run.

First, I have always known the dedication of PLSO members to the profession of land surveying. Although it is possible to get a taste for this dedication by reading the Oregon Surveyor and looking at the meeting minutes from Chapter and Board meetings, it is quite another to view it from the center of the activity. Even with our difficult financial year, I am amazed at the time and energy our members have put into outreach activities, seminars, and efforts to improve our organization. The level of dedication that PLSO members have to the profession is awe inspiring. While our profession has many challenges before it, after a year as Chair, I have renewed optimism that we will continue to grow and develop as a profession long into the future.

The second thing that I have learned as Chair is the value of our past leadership. In PLSO, it is very apparent that Past Chairs do not enjoy the luxury of resting on their laurels. My year in office would not have been possible without the continued efforts and involvement of our Past Chairs. As the Past Chair, Gary Anderson played a huge role in the continued leadership of the organization during the year. He led our membership committee and put substantial effort into helping improve our membership numbers over the course of the year. Gary Johnston (also a Past Chair) spent countless hours as our treasurer working and re-working


budget numbers as the organization tried to navigate through a difficult budget year. Bob Neathamer spent much time and effort in putting together the NSPS Affiliate Membership Program, a program that will help the PLSO grow and provide our members with much added value to their membership. A huge portion of the leadership in our organization comes from our past leaders who are still actively involved in the daily operation of the organization.

Finally, I have learned the incredible value of a strong management team that keeps an organization such as ours running day in and day out over the years. Mary Louise VanNatta and Jeanette DeHaven at VPR spend countless hours keeping the PLSO organized and functioning. For the public and much of

our membership, they represent the face of the PLSO (or at least the voice!). In addition to providing a crucial public interface, the folks at VPR also help to keep the organization's long term goals focused and are a fantastic source of history for the current leadership who are still learning the job. Their efforts provide

the foundation for the PLSO.

In closing, I would like to again thank all of the membership for the opportunity to serve as your Chair for 2012. I look forward to another year with the PLSO as the Past Chair and having the opportunity to continue working with our current Chair, Mr. Lee Spurgeon, and all of the members that make the PLSO such a fantastic organization. \circ



Editor's Note

■ Oran Abbott, PLS

his is my last Editor's Note for *The Oregon Surveyor*, which is a good thing for everyone else. The highly-skilled Greg Crites will be our new editor starting in January 2013. I will remain a member of the Publications Committee for another year, or until I find a replacement.

New members

One of the things that PLSO needs right now is new members. That sounds great, but I do not believe that a need for members correlates to a need for additional fees. I think membership in PLSO enhances a member's career in the State, in the U.S., and around the world. In addition to licensed surveyors, we have extensive abilities represented in the entire surveying workforce; many of whom are not licensed or PLSO members. I know several surveyors who are competent at surveying and fit into this category. They have a mastery in digital instruments, computer set-up and use, internet usage, computer drafting, photography applied to surveying, cell phone capabilities, apps, texting, Facebook, e-mail, etc. We do not give a license for any of these areas but we sure do use them every day.

Have you read the magazine Technology & more (t & m)? There is an article in the 2009-2 issue titled "Amazing Response to Landslide Damage," detailing a Union Pacific Railroad landslide on Willamette Pass in 2009. It involved a very interesting survey, along the railroad that lasted four months in lousy weather, with long hours, by a nationally recognized survey company. I noticed that none of this work had anything to do with boundary surveying, and was excellent surveying work. All of the work featured in this issue could have been accomplished by non-licensed surveyors. Maybe we should encourage more involvement in the PLSO by those who are non-licensed but do surveying work every day. Just a thought.

When we receive a new member into PLSO, it is beneficial to have a committee, workgroup, or networking forum ready for them to participate in. It is much better for everyone if the new member has some way to feel useful and included in our organization.

The Oregon Surveyor magazine PLSO has published six, printed issues of the Oregon Surveyor for years—it is included as one of our membership benefits. Now we are having discussions about reducing the number of issues to four per year, but at the same time raising our annual dues. Has there been an oversight regarding what our membership dues pay for, or are there too many fees in our system? How do we get someone new to join PLSO with the accompanying message,"Well, our magazine is a membership benefit you may receive six or four issues a year...or it could be a digital only...?"

Publishing the Oregon Surveyor as an online-only format is an option being considered. When was the last time you looked at the online version of an affiliate surveying association journal (i.e., the Evergreen State Surveyor)? I have a computer at home, but I do not have time to sit at the computer and



read a publication. Florida's surveying journal has been online for two years and I have yet to read a single issue. The front cover photo and the overall message of a journal carries more weight when it is printed and the hard copy is in someone's hands.

One more thing...

Enjoy reading *the Oregon Surveyor*, get involved with our association, and think about our future. And if you've neglected to renew your membership in the PLSO, please consider doing so soon.

Thank you for allowing me to be Editor. It has been a privilege.

Merry Christmas to you and your families. •

Oran, thank you for your beautiful photos and reliable work over the years! —The Oregon Surveyor



View from the PLSO office

■ Mary Louise VanNatta, CAE; PLSO Executive Secretary

Oregon's Capital City Welcomes You!

T's been a few years since the PLSO Conference has been in Salem and everyone here in PLSO's HQ welcome you back to the Cherry City for the Annual Conference, January 23–25, 2013.

I've had the pleasure of watching the conference committee work many hours to bring some fantastic programming to you. In just a few days you can get all the professional development hours you need for the year and help keep yourself competitive in this challenging market. If you choose your classes strategically, you can learn about lobbying, getting positive online referrals for your business, ethics, surveying with solar instruments, avoiding boundary problems, and more. Our featured speaker will be Gary Kent (no relation to Tim!), nationally known for his knowledge on survey business management.

Also enjoy the company of others in your profession, eat great food, and spend a little money at our auction, which will benefit the education and outreach programs, and more! If you bring your family or enjoy a little siteseeing, I recommend the Historic Willamette Heritage Center which will feature the exhibit, "When we were Young: Childhood around the Valley," the Capitol Building, with its walk of flags, Hallie Ford Art Museum, which features art of the Pacific Northwest and Native Americans along with its Print Study Center. Or for fun, try the new Gilgamesh Brewpub across the street.

A lot of important business will be happening at the conference and the success of your professional organization depends upon your involvement.



I'll close with my favorite quote from Theodore Roosevelt:

"Every man owes part of his time and money to the business or industry to which he is engaged. No man has a moral right to withhold his support from an organization that is striving to improve the conditions within his sphere."

See you in Salem! •

SURVEY MAPS CONTEST

January 23–25, 2013 Salem Conference Center Salem, Oregon

COME ONE, COME ALL! SUBMIT YOUR MAPS FOR A FRIENDLY CONTEST!

Let's double the number of entries from last year and have a large display of maps and presentation boards.

Prizes awarded to the top three (3) entries in each contest.

(Last year's winner not eligible)

FIRST PRIZE One free admission to the 2014 Annual PLSO Conference SECOND PRIZE \$100 • THIRD PRIZE \$75

* Cash prizes sponsored by Pacific Survey Supply *

Categories

- Record of surveys
- Subdivision & condominium plats
- ALTA land title surveys
- Topographic surveys
- Exhibit map(s)
- Public land plat(s)
- 3D Models

Submissions

Please submit one rolled paper copy (24" x 36") maximum (without your stamp and firm name).

Limit 3 maps (4 sheet max) per firm. *Sorry, entries cannot be returned*

Maps must be submitted by Monday, January 21 at 5 pm to be considered.

For entry forms, please see the PLSO website at www.plso.org or contact Kenneth Cochran, ken.cochran@hotmail.com, 503-256-6877.

ENEXGIZING





2013 **PLZ0** Annual Conference

January 23–25, 2013

Salem Conference Center 200 Commercial St SE | Salem, OR

Featuring

- Land surveying professional, national speaker and educator Gary Kent, LS—ALTA Surveys, Best Business Practices, Avoiding Boundary Problems.
- BLM on Restoration of Lost Corners; Government Agency Updates; Legal Descriptions; Ethics; GIS; Scanning, Politics, FEMA, NSPS, and more!
- Great exhibitors, auction, food, beverages and college alumni gatherings.



Register online at www.plso.org

Save \$50 if you register before 12/31/12!

January 23–25, 2013

Welcome Attendees!

■ Tim Kent, PLSO Conference Chair

welcome each of you to the 2013
Professional Land Surveyors of
Oregon Annual Conference. It's an
exciting and somewhat trying time for
the surveying profession as we continue
to grow and adapt, remaining optimistic
that the economy will improve. The
world of surveying is a thrilling area in
which to work/study/play, and we'll
continue to meet and bring inspired
people together in conferences like this,
to ensure that PLSO remains at the
cutting edge.

I'd like to give you an idea of what you can expect and what we hope to achieve

at this conference. We have an exciting line-up of topics and presenters this year, led by Gary Kent with three half-day presentations that I am sure you will find informational and educational. There also will be topics on boundary surveying, GIS, marketing, business practices, and other areas of interest.

We will have an exhibitor's social on Wednesday evening along with our new Education and Outreach auction on Thursday evening. Please plan to donate an item to be auctioned, and bid on some items as well! Remember that this event is an excellent way to support the

needs of the PLSO, now and into the future.

I'd like to close by thanking each of you for supporting our conference and bringing your expertise to our gathering. You, as PLSO members, have the vision, the knowledge, and the experience to help us pave our way into the future. You are truly our greatest asset today and tomorrow, and we could not accomplish what we do without your support. Stay engaged, keep us proactive and help us shape the future of surveying by supporting PLSO. My personal respect and thanks goes out to all of you. •

Wednesday, January 23

Room and Time	Santiam Room 1 & 6	Santiam Room 2	Santiam Room 3	Santiam Room 4	Santiam Room 5	Lobby	Croisan Creek A	Croisan Creek B	Croisan Creek C	Pringle Creek			
7:00 ам	REGISTRATION 7 AM to	REGISTRATION 7 AM to 4 PM Scanning Project at Marketing. New Officer Grass Roots Forest Service Auction Surveying with DLC Corner 😢											
8:00 am	Scanning Project at City of Troutdale, by Christine Amedzake	Marketing, by Paula Creekmore	New Officer Orientation	Grass Roots Lobbying & Political Involvement, "Why Does It Matter?" by Darrel Fuller, Fred VanNatta, Rep. Vicki Berger	Forest Service Surveying Program, by Bill Ham	rveying Program,		Surveying with Solar Instruments, by Tim Kent	DLC Corner Restoration, by Carl Clinton	Sonference Office			
9:30 AM	BREAK					XHB XHB		BREAK					
10:00 ам	Community Flood Management Issues, by Christine Shirley	Marketing, by Paula Creekmore (repeat)	PLSO Board Meeting	How To Handle the Power of Positive Reviews, by Tim Fahndrich, Mary Louise VanNatta	BPA Surveying Program, by Mike Magyar			Surveying with Solar Instruments, by Tim Kent (repeat)	BLM Surveying Program, by Mary Hartel				
11:30 ам	LUNCH—Keynote/W	elcome with Lee Spurg	eon and Bob Neathame	r • Program - Exhibit	or Presentations • Loc	ation:	Willamette Rive	r Rooms (second floor)					
1:00 рм	FEMA Update, by Christine Shirley	Legal Descriptions, by Earl Morris	PLSO Board Meeting (continued)	Survey Profession Ethics & Business Practices, by Jon Warren	Planning, by Randall O'Toole	ympics OPEN	Silent Auction Viewing and Bidding	GIS, by Rick Breckenridge	DLC Corner Restoration, by Carl Clinton (repeat)				
2:30 рм	BREAK							BREAK					
3:00 РМ	Un-Numbered A-Zones, by Christine Shirley	Legal Descriptions, by Earl Morris (continued)	PLSO Board Meeting (continued)	Survey Profession Ethics & Business Practices, by Jon Warren (continued)	Planning, by Randall O'Toole (continued)	Exhibits & Survey Olympics OPEN		GIS, by Rick Breckenridge (continued)	Fish & Wildlife Service Surveying Program, by David Hills				
4:30 PM	:30 PM Exhibitor's Reception—Exhibit Area (First Floor)												

PLSO CONFERENCE

January 23-25, 2013

Thursday, January 24

Room and Time	Santiam Room 1 & 6	Santiam Room 2	Santiam Room 3	Santiam Room 4	Santiam Room 5	Lobby	Croisan Creek A	Croisan Creek B	Croisan Creek C	Pringle Creek		
7:00 AM	REGISTRATION 7 AM to 4 PM											
8:00 AM	Avoiding Boundary Problems, by Gary Kent	Legal Descriptions, by Earl Morris (repeat)	Effective Writing, by Gail Tycer	GeoAutomation, by Jon Warren, Chris Aldridge	Exhibitor Data Collection Presentations	Exhibits & Survey Olympics OPEN	Silent Auction Viewing and Bidding GIS, by Rick Breckenridge		Error Theory, by Jack Walker	Conference Office		
9:30 AM	BREAK					vey 0		BREAK				
10:00 ам	Avoiding Boundary Problems, by Gary Kent (continued)	Legal Descriptions, by Earl Morris (continued)	SCORE, by TBD	What Comes After RTK?, by Gavin Schrock	Exhibitor Data Collection Presentations (continued)	Exhibits & Sur		GIS, by Rick Breckenridge (continued)	ArcGis Tools, by Mason Marker			
11:30 ам	LUNCH—PLSO Ann	ual Meeting, Willame	tte River Rooms (se	cond floor)								
1:00 рм	Water Boundaries & Waterway Ownership, by Jennie Bricker, Shawn Kampmann	Managing Your Business, by Gary Kent	Effective Writing, by Gail Tycer (repeat)	GeoAutomation, by Jon Warren, Chris Aldridge (repeat)	Exhibitor Data Collection Presentations (continued)	Exhibits & Survey Olympics OPEN	Restoration of Lost Corners, BLM, by Tim Moore		Error Theory, by Jack Walker (repeat)			
2:30 рм	BREAK											
3:00 РМ	Water Boundaries & Waterway Ownership, by Jennie Bricker, Shawn Kampmann (continued)	Managing Your Business, by Gary Kent (continued)	SCORE, by TBD (repeat)	What Comes After RTK?, by Gavin Schrock (repeat)	Exhibitor Data Collection Presentations (continued)	Exhibits CLOSED	Restoration of Lost Corners, BLM, by Tim Moore (continued)		ArcGis Tools, by Mason Marker (repeat)			
4:30 PM	OIT Alumni Gathering—Second Floor Foyer, North Side • OSU Alumni Gathering—Second Floor Foyer, South Side											
6:00 PM	Dinner and Education & Outreach Auction, Willamette River Room											

Education & Outreach Auction at the 2013 PLSO Conference

PLSO members are encouraged to bring donations. Large or small, all bring support to this important fundraising effort. Items can be provided individually, or through the combined efforts of a group. Some of the best contributions result from their unique or creative character.

Auction items will be accepted throughout the morning on Wednesday, Jan. 23 in a room (Croisan Creek A) reserved for securing and displaying the contributions. After items are received and catalogued, they will be displayed until the room is closed on Thursday, Jan. 24 at 11:30 Am. On January 23 & 24, registrants can bid on silent auction items. Successful bidders will be able to purchase their winnings before the oral auction begins.

The PLSO auction dinner will start at 6:00 PM on Thursday. Light entertainment will be provided during dinner. The entertaining oral auction for a limited number of special items will begin as dinner concludes—about 6:30 PM. The oral auction should close around 8 PM.

Everyone should plan on attending dinner and participating in the auction. Dinner is included with conference registration, and this will be the only scheduled evening event.

Start looking for unique items that you or your chapter can offer to this year's auction.
Help make this a memorable event to support PLSO's outreach efforts. •



www.plso.org

REGISTER ONLINE

Friday, January 25

Room and Time	Santiam Room 1 & 6	Santiam Room 2	Santiam Room 3	Santiam Room 4	Santiam Room 5	Lobby	Croisan Creek A	Croisan Creek B	Croisan Creek C	Pringle Creek Room
7:00 AM	REGISTRATION 7 AM 1	to 1 PM			Past PLSO Board Presidents' Coffee, PLSO President's Suite	REGISTRATION 7 AM to 1 PM				
8:00 am	ALTA/ACSM Land Title Surveys— A Field Perspective, by Gary Kent	Interview Skills, by Ann Snelling	ODOT/OUN, by Ron Singh	Corps of Engineers Program, by Mel Littlell	OSBEELS Update , by JR Wilkinson, Allen McCartt		Restoration of Lost Corners, BLM, by Tim Moore (repeat)		High School Student Program	Conference Office
9:30 AM	BREAK					Exhibits & Survey	BREAK			اق
10:00 ам	ALTA/ACSM Land Title Surveys— A Field Perspective, by Gary Kent (continued)	Railroad Safety, by Jim Irvin	NGS Program, by Mark Armstrong	Litigation of Surveying Court Case, by Dan Duyck, Attorney	Corner Recovery, by Kermit Carlyle	Olympics (First Floor)	Restoration of Lost Corners, BLM, by Tim Moore (continued)		High School Student Program (continued)	
11:30 ам	M LUNCH—High School Students and College Presentations, Map & Survey Olympics Contest Awards									
1:00 рм			GPS Users Group	Litigation of Surveying Court Case, by Dan Duyck, Attorney (repeat)	OSBEELS Update , by JR Wilkinson, Allen McCartt (repeat)		State Plane Coor by Larry Signani	•		
2:30 PM			BREAK				BREAK			
3:00— 4:30 pm			GPS Users Group (continued)		Corner Recovery, by Kermit Carlyle (repeat)		State Plane Coor by Larry Signani (repeat)	•		

Speaker Highlights

Gary Kent, LS

Courses: Avoiding Boundary Problems—Thursday

Managing Your Business—Thursday

ALTA/ACSM Land Title Surveys A Field Perspect

ALTA/ACSM Land Title Surveys—A Field Perspective—Friday

Gary Kent is Director of Surveying at The Schneider Corp., a 42-year-old consulting firm based in Indianapolis providing solutions in surveying, GIS, 3D graphics, architecture, and civil, municipal and transportation engineering. A past-president of both ACSM and the Indiana Society of Professional Land Surveyors, Gary is registered to practice surveying in Indiana and Michigan. He is chair of both the NSPS/ACSM committee and the ALTA committee on the ALTA/ACSM Standards. He currently sits on the Indiana State Board of Registration for Land Surveyors and is also a member of the adjunct faculty at the Purdue campus in Indianapolis where he teaches Land Survey Systems, Legal Descriptions, Boundary Law and Property Surveying.

Tim Moore, PLS

Course: Restoration of Lost Corners—Thursday

Tim Moore is a cadastral surveyor for the BLM Oregon State Office. He started his career with BLM in 1980, has worked in three different state offices (jurisdictions), performing a variety of cadastral surveys and services in seven different states. Tim enjoys sharing his knowledge and experiences and has instructed at various technical workshops and seminars.

Christine Shirley

Courses: Community Flood Management Issues—Wednesday

FEMA Update—Wednesday

Un-Numbered A-Zones—Wednesday

Christine Shirley is a Natural Hazards and Floodplain Specialist at the Oregon Department of Land Conservation and Development. The goal of the DLCD is to provide for protection of people and property from natural hazards through sound land-use planning.

Triathlon—PLSO Team TriPod results

■ Renee Clough

This wraps up the 2012 racing season. I will start compiling teams for the 2013 season in February. Watch the triathlon group e-mail list for details.

McMinnville Sprint

John Minor

Swim, 500 YARDS—12 minutes, 28 seconds

Harvey Christenson

Bike, 13.1 MILES—51 minutes, 22 seconds

Renee Clough

Run, 3.1 MILES—26 minutes, 53 seconds

Blue Lake

► Placed second in their division

Renee Clough

Swim, 1500 METERS—29 minutes, 2 seconds

Vincent Logan

Bike, 40 km—1 hour, 12 minutes, 11 seconds

Russ Dodge

Run, 10 км—49 minutes, 55 seconds

Best in the West

► Placed third in their division

Chris Moorhead

Swim, 500 METERS—10 minutes, 30 seconds

Harvey Christenson

Bike, 20 km—53 minutes, 29 seconds

Rick Jones

Run, 5 км—24 minutes, 25 seconds



McMinnville Sprint Triathlon—John Minor, Renee Clough, Harvey Christenson



Blue Lake Triathlon—Russ Dodge, Renee Clough, Vincent Logan



The Prime Meridian

■ Chuck Wiley



The plaque above me is inscribed "Greenwich Meridian" with "East Longitude" over my right shoulder, and "West Longitude" over my left shoulder.

want to share with you my adventure visiting the Prime Meridian at Greenwich in London, UK.

My opportunity to stand on the

My opportunity to stand on the Prime Meridian and have one foot in the Western and the other in the Eastern hemisphere at the same time came about as a result of a long-anticipated trip with high school friends of both my wife and myself. I had gone to high school with Tom, and my wife had gone to high school with Sue. As a matter of fact, Tom introduced me to my wife and my wife introduced him to Sue. Neither Sue nor I have forgiven either of them yet.

The adventure began with a long Tube trip from our hotel in Swiss Village (a section in the northwesterly part of London). I have to say that the Tube is the way to get around in London. Some stations are more handicapped friendly than others, but all in all it is better than driving on the wrong side of the car, not to mention the road. I mentioned the

handicapped amenities as I was on pain medication due to a herniated disc that was re-injured upon arrival in London five days earlier. I am a trusting husband and took the anti-inflammatory pills that my wife was feeding me.

Unbeknownst to me, I was being given the PM version which only added to my jet lag. When I discovered what she was doing, I corrected the error of her ways. At least I think it was an error.

If you visit England and decide to tour any public exhibits, be sure to arrive early in the day. The English are very quick to close shop at the end of the day—sometimes, even before the end of the day. I believe that it has something

Continues ▶



The Prime Meridian, continued

to do with the after-work meetings that seem to be held at every pub. And there are a lot of meetings because there are a lot of pubs. I know this from experience. But that is a story for later.

After dragging my numb leg from the Tube station in Greenwich for about two miles, we discovered that the exhibit had closed before our arrival (a few minutes past 5 PM). There must have been one of those staff meetings at the pub down the street.

After my initial disappointment and trying to figure out a way to scale the fence, I was able to get a few pictures of the exhibit, which looked quite nice. Then I noticed an iron gate and fence along a path that crossed below the new exhibit area. I decided to investigate. As it turned out, I was able to complete my endeavor on an older section of the exhibit.

I would like to return to the Royal Observatory someday to see the new exhibit. Perhaps someone will want me to verify the location and I will need to spend a few days observing the line. I can dream, can't I? •

EXHIBITORS

Join us at the 2013 PLSO Conference

January 23—24, 2013, Salem Conference Center Please contact Jeff Whittaker at jwhittaker@pacificsurvey.com. Booth space is limited so register early!



HOFLAND SURVEY MONUMENTS

Pipe Monuments • Concrete Markers • Custom Stainless • Aluminum • Brass • Iron • Copper

RICHARD HOFLAND 503.320.2685 hoflandsurvey@earthlink.net P.O. BOX 515 145 W. MAIN STREET YAMHILL, OR 97148

Oregon Land Survey Law #1 January 3-4, 2013 • 8 am-5 pm

Oregon State University, Owen Hall, Room 110

Speakers Prof. Robert Schultz, PE, PLS Tyler Parsons, PLS, WRE, CFEDS

Program This 2-day workshop explains the basic Oregon land surveying statutes and common law decisions. It introduces the surveyor to the legal portion of the profession. The information is helpful in preparation for the Oregon four-hour session of the Principles and Practice of Land Surveying (PLS) exam. **Cost** \$280

Oregon Land Survey Law #2A January 17–18, 2013 • 8 am–5 pm

Speakers Prof. Robert Schultz, PE, PLS
Dennis L. Bartoldus, Attorney at Law
Program On Thursday, this law workshop will extend the
materials from Workshop No. 1 into the areas of
agreements, adverse possession, and ethics. The Friday
session will include a discussion on water boundaries and

Register online http://cce.oregonstate.edu/workshops/ For more information Nancy Brickman, 541-737-4273

surveyor duties with respect to other parties.

"Want To Get Started Using GPS for Surveying?"

- Dual Frequency Systems start at less than \$10,000.00
 Oregon/Washington Real Time Network Ready. Oregon is free!
- Single Frequency Systems (Base and Rover) less than \$8,000.00 Easy Post Processing, Software included.
- · Ashtech. 20+ years of quality you can depend on.
- Includes training and one year of support.

Resource Supply, LLC 11607 SW Winter Lake Drive

Tigard, OR 97223 Call Jon at 503-521-0888 today www.resourcesupplyllc.com Email: jon@resourcesupplyllc.com



3D Laser Scanning and Industrial Measurement Services

Offering Comprehensive Survey Services for Project Development and Construction

Proudly Supporting PLSO For 30 Years!



BEGIN WITH THE END IN MIND. 503.684.0652 westlakeconsultants.com

Registry of Stolen Surveying Instruments

Need help finding stolen survey equipment? List your information on the NSPS website and your equipment may be found!

Email this information to trisha.milburn@acsm.net:

- Description of instrument including serial number
- Location where equipment was stolen; include nearest town and state
- Date stolen
- Contact person; include phone and/or email




NOW YOU CAN HAVE A PERFECT POINT OF VIEW FROM ANYWHERE **Trimble VISION** Trimble Vision™ is designed to make surveying more efficient wherever the job takes you. Our portfolio of solutions provides you with the ideal tool kit to get your job done right the first time. **Choose Your Vision:** www.trimble.com/trimblevision Trimble. © 2012, Timble Navigation Limited. All rights reserved. Timble and the Globe & Triangle logo is a trademark of Trimble Navigation Limited, registered in the United States and in other countries. All other trademarks are the property of their respective owners.

FOR MORE INFORMATION CALL YOUR TRIMBLE DEALER GeoLine Positioning Systems Portland, OR 800-523-6408 Pacific Survey Supply Medford, OR 800-866-9130

The Lost Surveyor

Oran Abbott



Latitude 45° 31' 40" N Longitude 122° 41' 24" W

The stained glass window was designed and installed by David Povey of the Povey Brothers in the late 1800s. Can you tell me where it is located?

Answer on page 1

Join the PLSO online social networks!

facebook.

Join us on Facebook: Professional Land Surveyors of Oregon

Linked in.

Join the PLSO group: www.linkedin.com

twitter

Follow us at: www.twitter.com/ORLandSurveyors



Follow our RSS feed: https://plso.org/feed